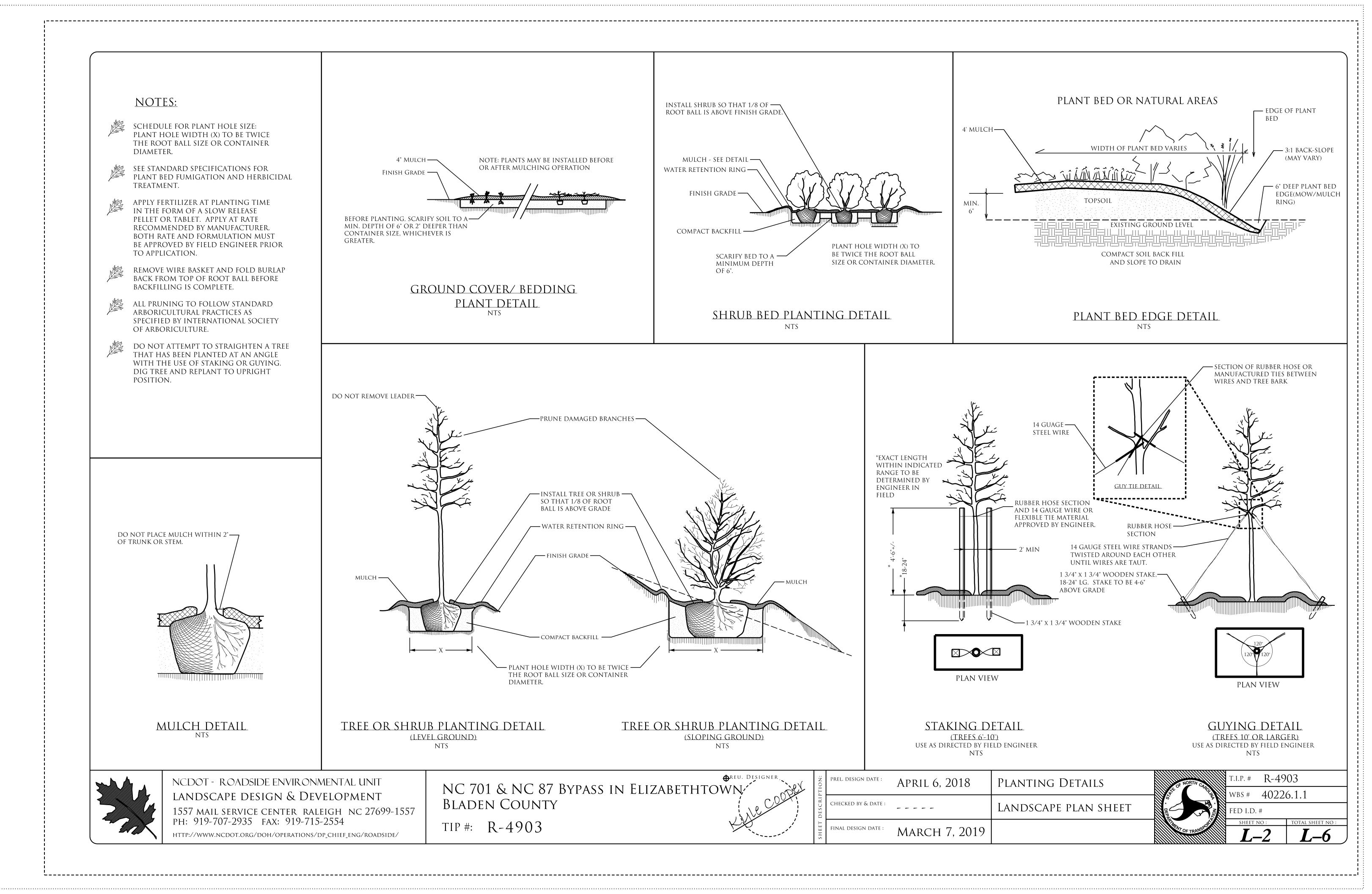


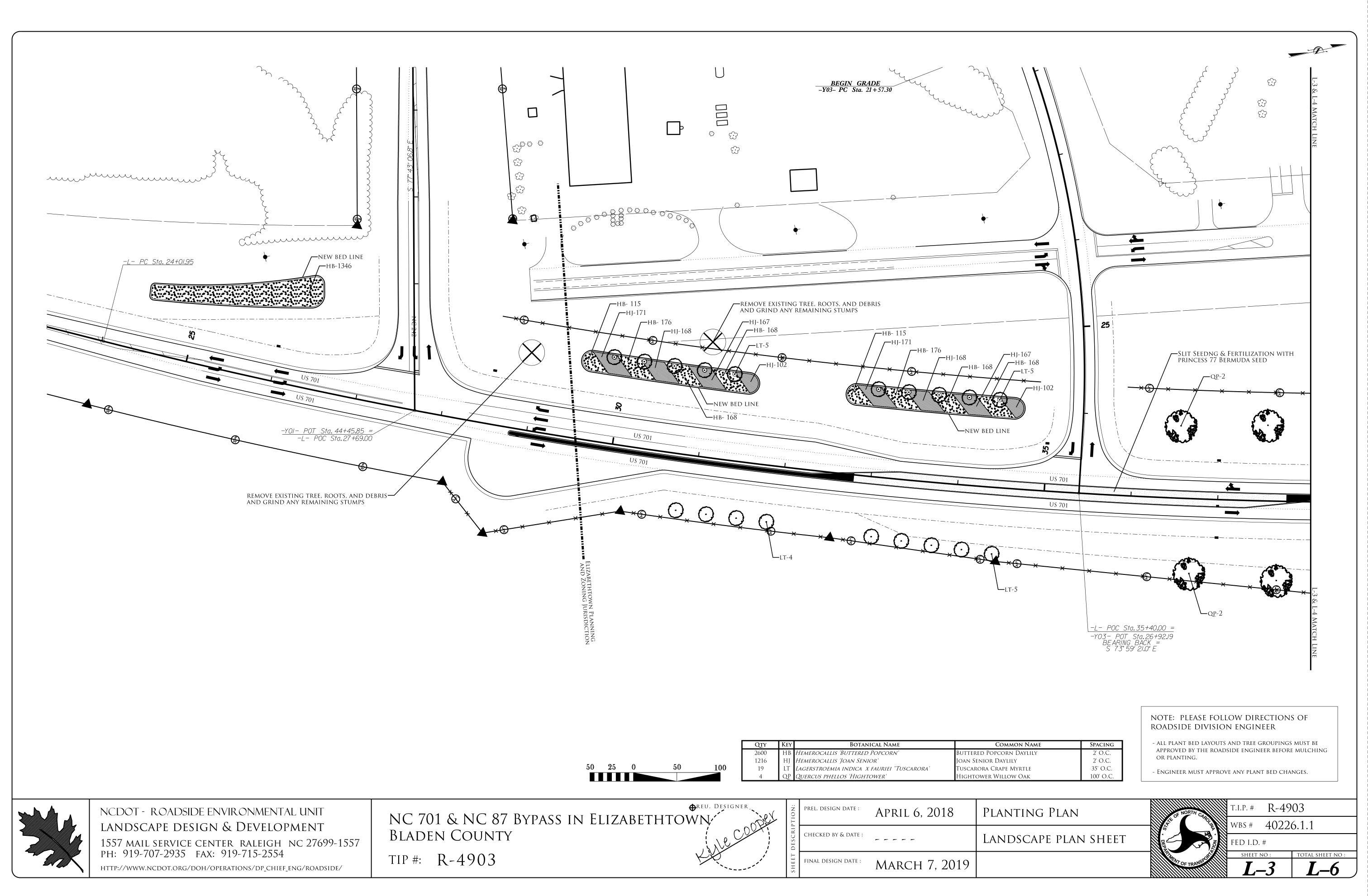
۱\_\_\_\_\_

OTANICAL NAME	COMMON NAME	SIZE	CALIPER	FURNISH	A.S.N.S.	REMARKS
auriei 'Tuscarora'	Tuscarora Crape Myrtle	7-8'		B&B	2.5	35' O.C.
ver'	Hightower Willow Oak		2-2.5"	B&B	2.2	100' O.C.
Perennials						
opcorn'	Buttered Popcorn Daylily	6-12"	1 1	#1 Cont	13.2.3	2' O.C.
r'	Joan Senior Daylily	6-12"	1 1	#1 Cont	13.2.3	2' O.C.
n (Princess 77 Bermuda)						
al Treatment						4" Depth
l Treatment						
15"						

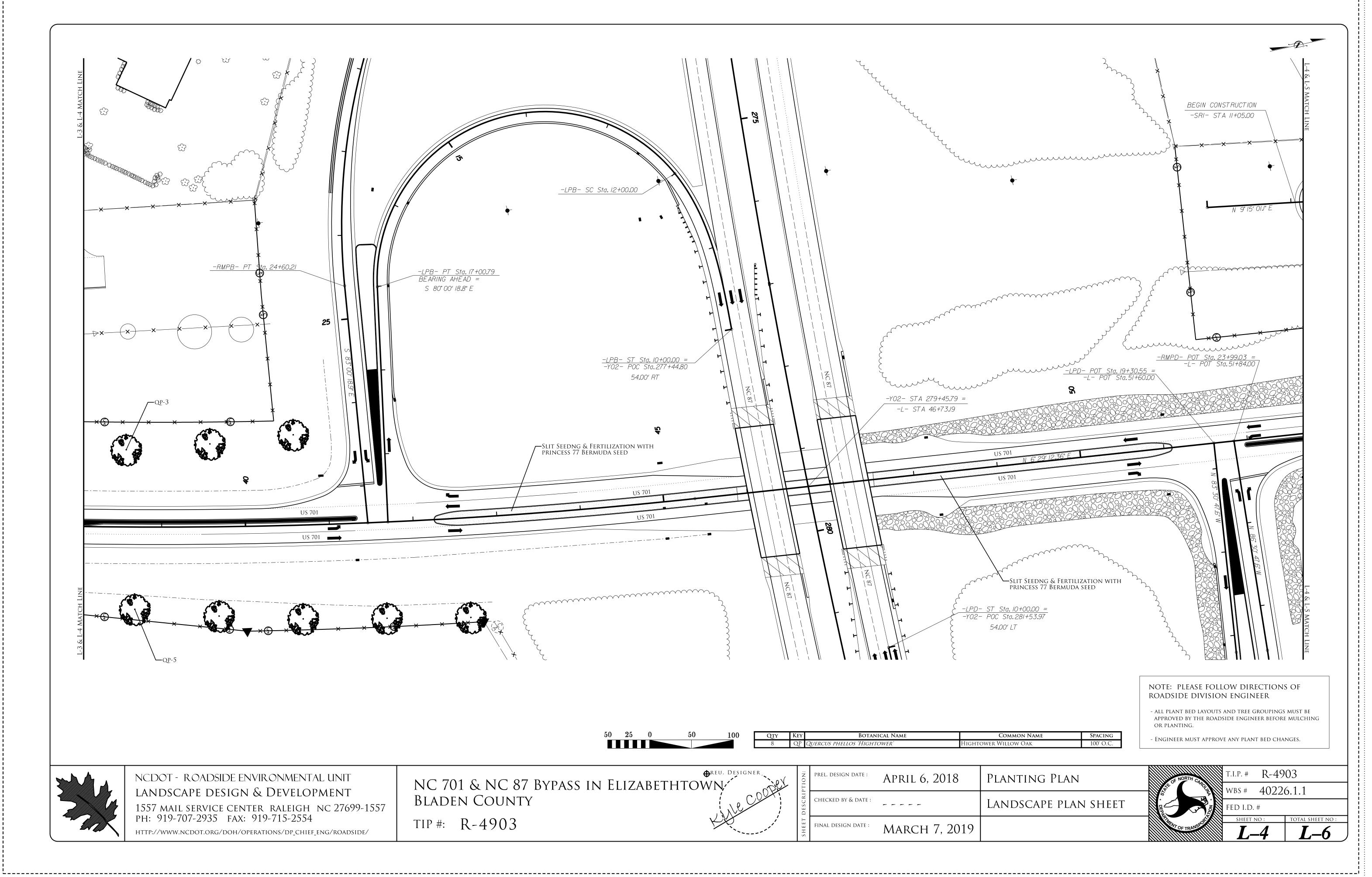
	LOCATION: NC 701 & NC 87 Bypass in Elizabethtown
JA	TYPE of WORK: TIP
PORTATION	COUNTY: Bladen County

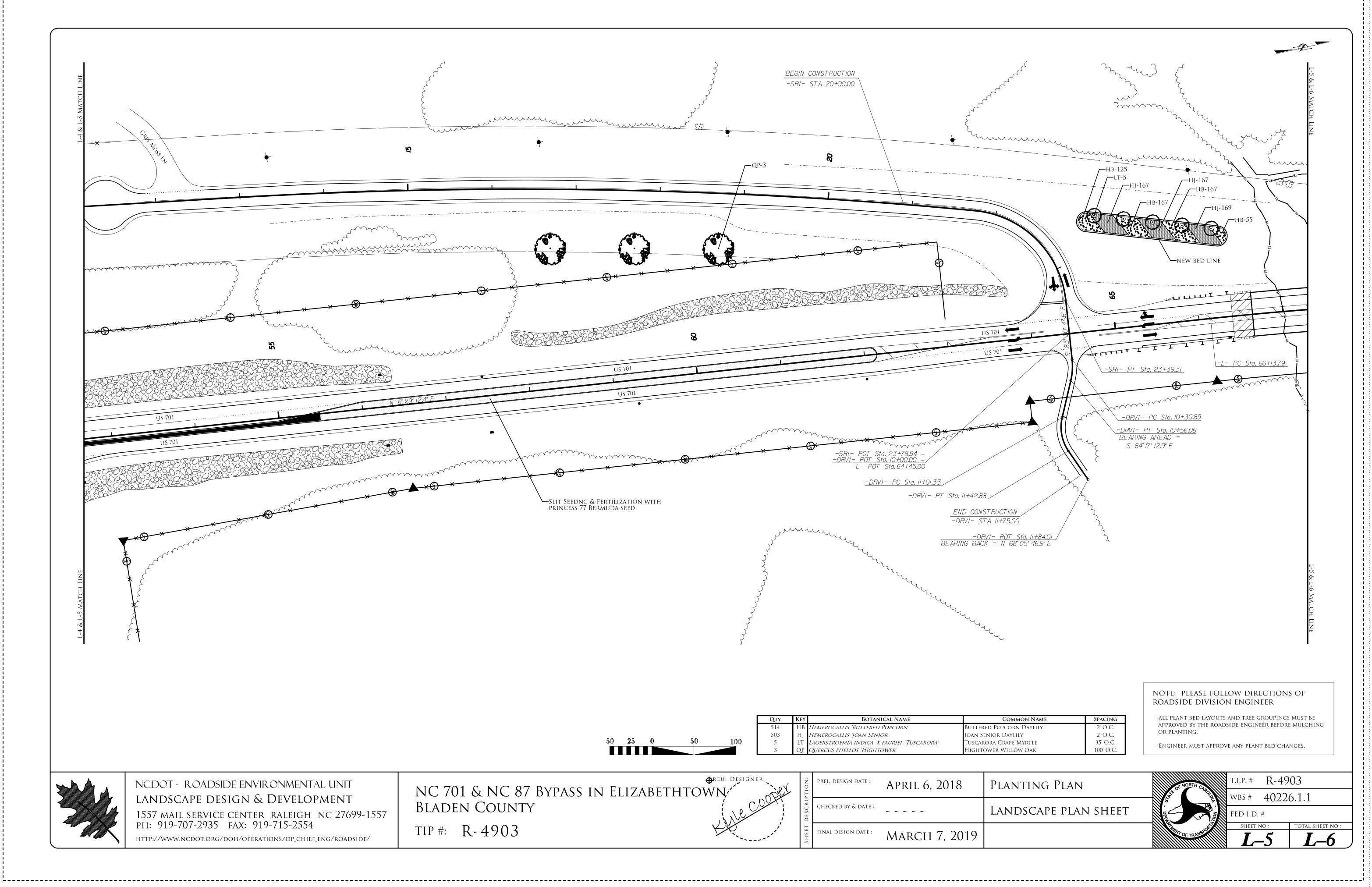
	T.I.P. #	STATE PROJECT W.B	.S. #	SHEET #	SHEET # TOTAL
The second second	R-4903	40226.1.	1	L1	6
M	FED. PROJ. #	DESCRIP	TION		DIVISION
		TIF	)		6
RRELL DARE	County Line City or Town L Exist. Right of W Prop. Right of W (By Others) Prop Right of W (By Contract) Exist. Control of Prop. Control of A Property Line Easement Line Slope Stake Line Exist. Fence Prop. Woven Wir Prop. Chain Linl Exist. Road Prop. Road Guardrail Survey Line Denotes Line Equ Bridge Culvert Railroad Woods Exist. Telephone Prop. Telephone I Tower Pole and Exist. Power Pole Sanitary Sewer L Water Line Gas Line Picnic Shelter Regeneration Reforestation	Yay Line Marker Access Line Access Line Access Line e Fence Fence Fence Fence Pole Line Jole Line Access Line Sheet			
	L 2.0 - Plantin L 3.0 - L 6.0	- Planting Plans			
	L 3.0 - L 6.0	- Planting Plans			
	L 3.0 - L 6.0	- Planting Plans		4/201	18
	L 3.0 - L 6.0	- Planting Plans BY: KC DAT REVISION	IS		18
	L 3.0 - L 6.0 PREPARED I	- Planting Plans BY: KC DAT REVISION	<b>IS</b> Cript	ION	
	L 3.0 - L 6.0 PREPARED I DATE 04/06/2018 R	- Planting Plans BY: KC DAT REVISION	IS CRIPT eratio	ION n & Ove	erseeding
	L 3.0 - L 6.0 PREPARED I DATE 04/06/2018 R 03/06/2019 A	- Planting Plans BY: KC DAT REVISION DESC Remove Sod/ Add A	IS CRIPT eratio NC 2	ION n & Ove 42, thre	erseeding e oak
	L 3.0 - L 6.0 PREPARED I DATE 04/06/2018 R 03/06/2019 A tr	- Planting Plans BY: KC DAT REVISION DESC Remove Sod/ Add A	IS CRIPT eratio NC 2	ION n & Ove 42, thre	erseeding e oak
	L 3.0 - L 6.0 PREPARED I DATE 04/06/2018 R 03/06/2019 A tu a	- Planting Plans BY: KC DAT REVISION DESC Remove Sod/ Add A add dayliy bed near rees near the old L dditional seeding	IS CRIPT eratio NC 2 JS-701	ION n & Ove 42, thre road b	erseeding ee oak ed, &
	L 3.0 - L 6.0 PREPARED I DATE 04/06/2018 R 03/06/2019 A tu a 2014 Americ	- Planting Plans BY: KC DAT REVISION DESC Remove Sod/ Add A add dayliy bed near rees near the old L dditional seeding can Standard fo	IS CRIPT eration NC 2 JS-701	ION n & Ove 242, thre road bo <b>rsery \$</b>	erseeding ee oak ed, & Stock
	L 3.0 - L 6.0 PREPARED I DATE 04/06/2018 R 03/06/2019 A tu a 2014 Americ 2018 NCDOT	- Planting Plans BY: KC DAT REVISION DESC Remove Sod/ Add A add dayliy bed near rees near the old L dditional seeding can Standard for STANDARD S	IS CRIPT eratio NC 2 JS-701 or Nu SPEC	ION n & Ove 242, thre road bo rsery { IFICAT	erseeding ee oak ed, & Stock
	L 3.0 - L 6.0 PREPARED I DATE 04/06/2018 R 03/06/2019 A 11 2014 Americ 2018 NCDOT PRE	- Planting Plans BY: KC DAT REVISION DESC Remove Sod/ Add A add dayliy bed near rees near the old L dditional seeding can Standard fo	IS CRIPT eratio NC 2 JS-701 or Nu FICE (	ION n & Ove 42, thre road b rsery ( IFICAT	erseeding ee oak ed, & Stock TONS
	L 3.0 - L 6.0 PREPARED I DATE 04/06/2018 R 03/06/2019 A tu a 2014 Americ 2018 NCDOT PRE NCDOT- RC	- Planting Plans BY: KC DAT REVISION DESC Remove Sod/ Add A add dayliy bed near rees near the old U dditional seeding can Standard fo STANDARD S EPARED IN THE OF	IS CRIPT eratio NC 2 JS-701 Dr Nu FICE ( NMEI	ION n & Ove 242, thre road b rsery ( IFICAT DF: NTAL U	erseeding ee oak ed, & Stock TIONS
	L 3.0 - L 6.0 PREPARED I DATE 04/06/2018 R 03/06/2019 A 11 2014 Americ 2018 NCDOT PRE NCDOT- RC AESTHE	- Planting Plans BY: KC DAT REVISION DESC Remove Sod/ Add A add dayliy bed near rees near the old L dditional seeding can Standard for STANDARD S EPARED IN THE OF DADSIDE ENVIRO	IS CRIPT eratio NC 2 JS-701 Or NU OF NU FICE C NMEI NG SE	ION n & Ove 42, thre road be rsery ( IFICAT OF: NTAL U ECTION	erseeding ee oak ed, & Stock TONS





\_\_\_\_\_\_

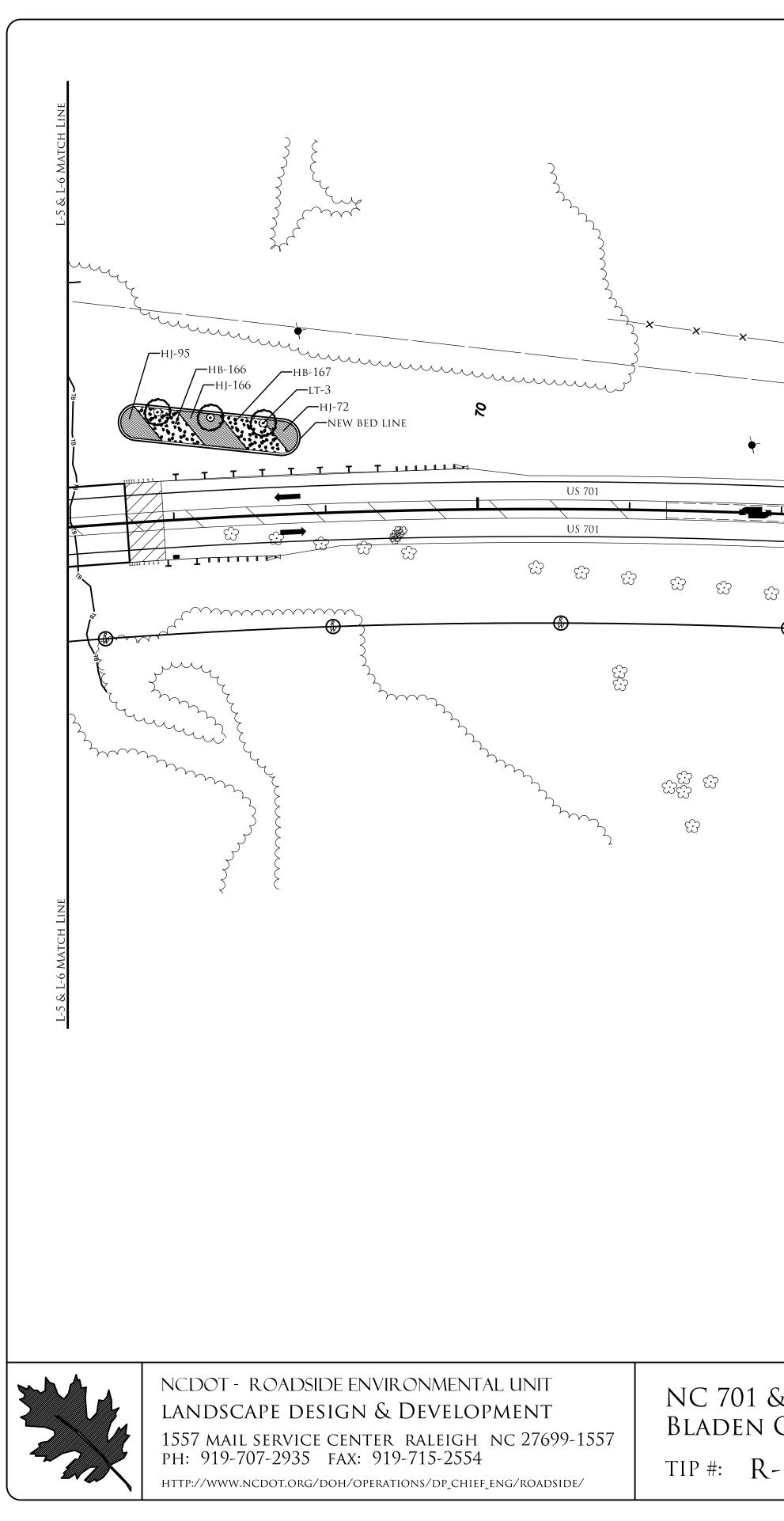




\_\_\_\_\_

.....

.....




L- PT Sto. 74+9472	
50 25 0 50 100 333 HJ <i>Hemerocallis 'Joan Senior'</i> Joan	Common Name Tered Popcorn Daylily I Senior Daylily Carora Crape Myrtle PLANTING LANDSCAP

## ROADSIDE DIVISION ENGINEER - ALL PLANT BED LAYOUTS AND TREE GROUPINGS MUST BE APPROVED BY THE ROADSIDE ENGINEER BEFORE MULCHING Spacing OR PLANTING. 2' O.C. 2' O.C. - Engineer must approve any plant bed changes. 35' O.C.

LANTING	Plan

LANDSCAPE PLAN SHEET



$\mathbf{N}$	FED I.D.	#	
<u>- ()</u>	WBS #	1022	6.1.1
<u>-                                    </u>	T.I.P. #	R-49	

NOTE: PLEASE FOLLOW DIRECTIONS OF

<u>-L- POT Sta. 80+89.74</u>